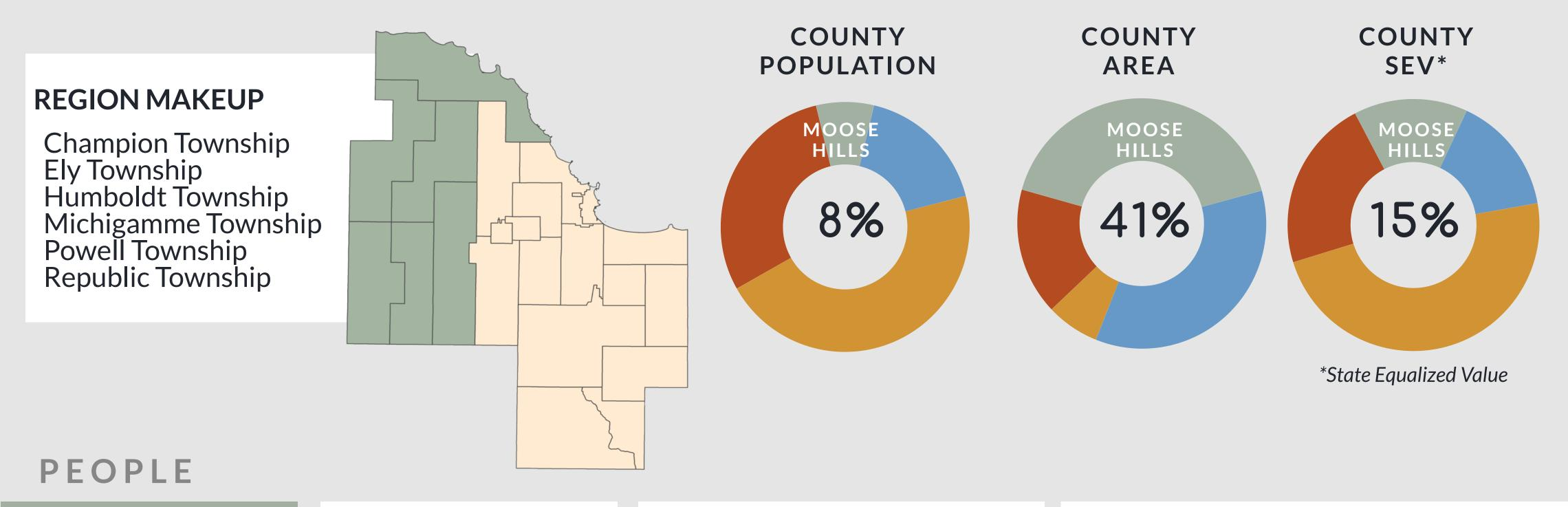
REGION DASHBOARD: MOOSE HILLS

"Our western gateway, abounding with natural beauty"



POPULATION (2017)

4,938

HOUSEHOLDS

2,207

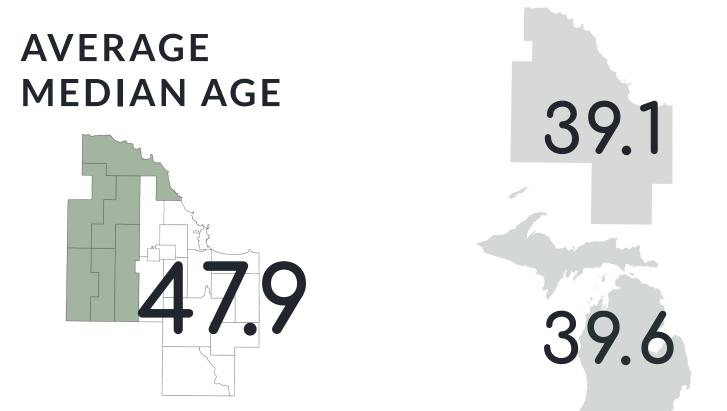
POPULATION GROWTH

7-7.8% 2010-2017

-0.9% 2000-2010

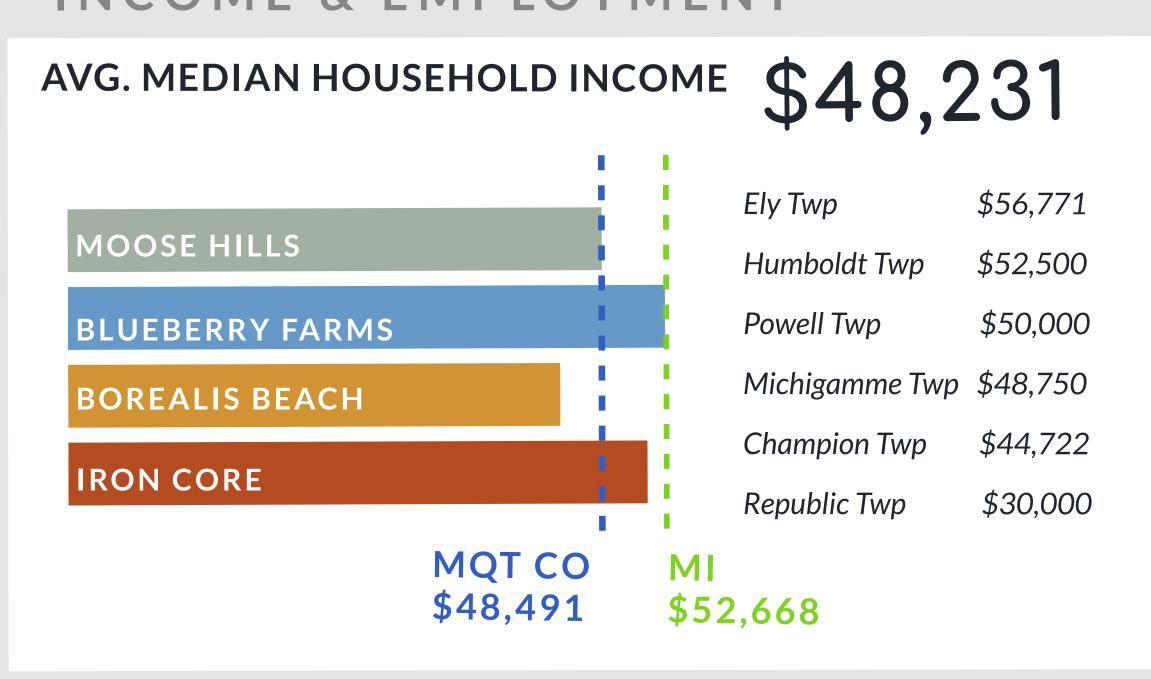
AGE PROFILE


18 & UNDER 65 & OLDER 21.8% 22%



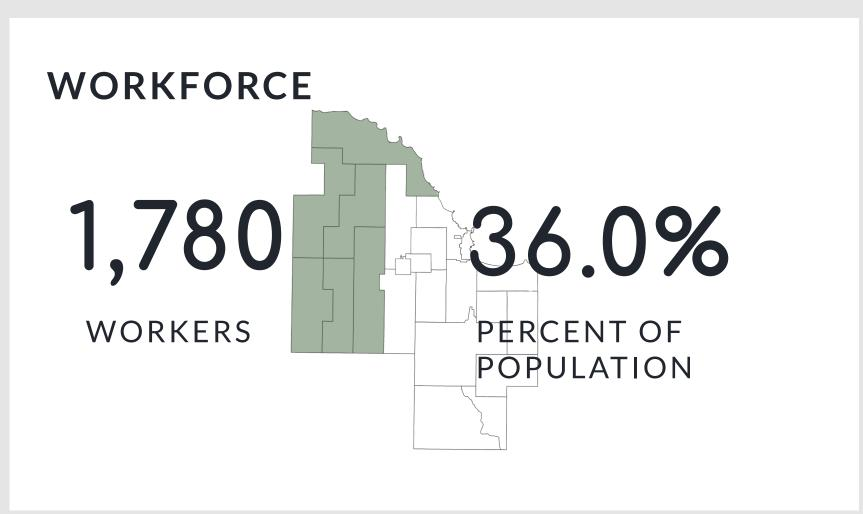
Source: U.S. Census Bureau, 2010 Demographic Profile, Profile of General Population and Housing Characteristics

INCOME & EMPLOYMENT







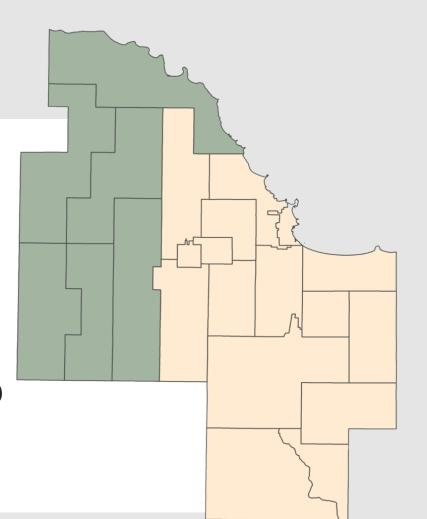


REGION DASHBOARD: MOOSE HILLS





Champion Township
Ely Township
Humboldt Township
Michigamme Township
Powell Township
Republic Township



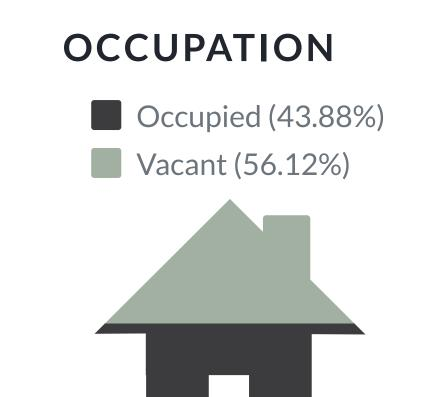
HOUSING

HOUSING UNITS

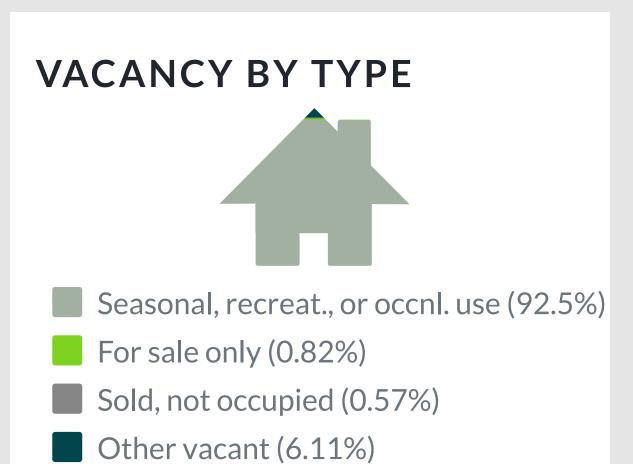
4,403


VACANT HOUSING UNITS

2,471



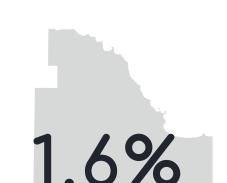
Homeowner units currently for sale and

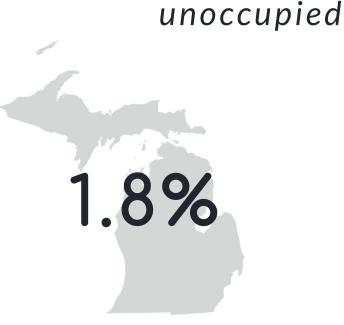




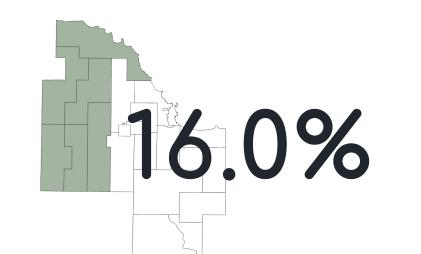












Rental units currently for rent and unoccupied

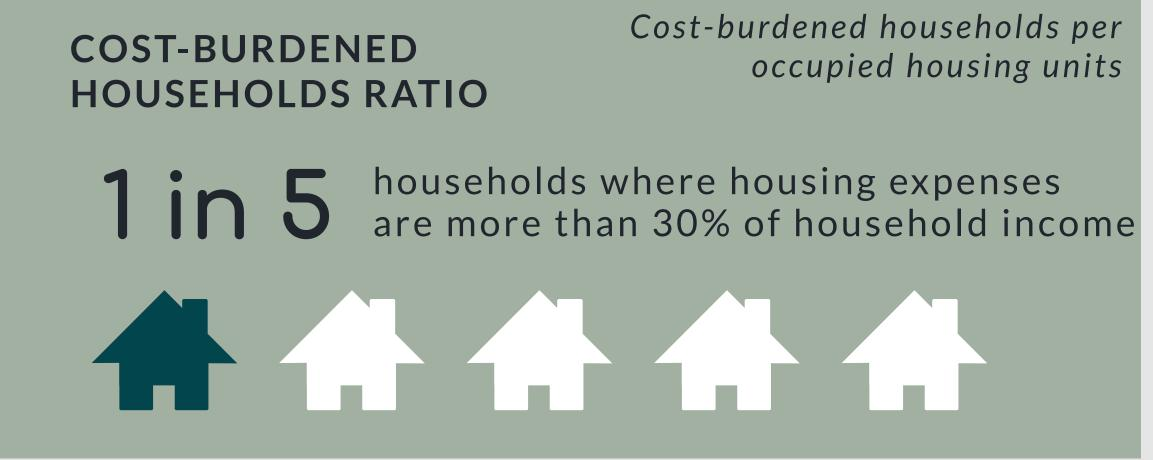




Homeowner vacancy rate below 1.5% and/or rental vacancy rate below 7% generally indicate a housing shortage, while homeowner vacancy rate over 2% or rental vacancy rate over 10% indicates a weak housing market and can lead to blight.

Source: https://www.governing.com/topics/urban/gov-metro-housing-vacancy-rates-2017.html

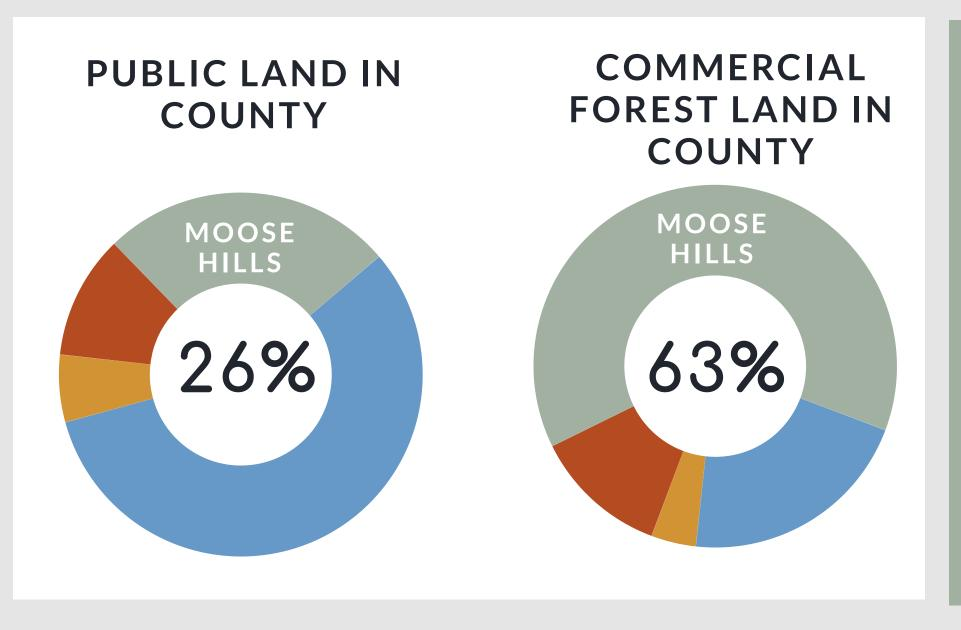
MEDIAN MONTHLY HOUSING EXPENSES Sum of payments including utilities, fuel, insurance, mortgage, rent			
HOMEOWNERS*			RENTERS
	\$1,173	Ely Twp	\$583
	\$950	Humboldt Twp	\$667
	\$1,250	Powell Twp	N/A
	\$1,139	Michigamme Twp	N/A
	\$755	Champion Twp	\$775
	\$835	Republic Twp	\$542

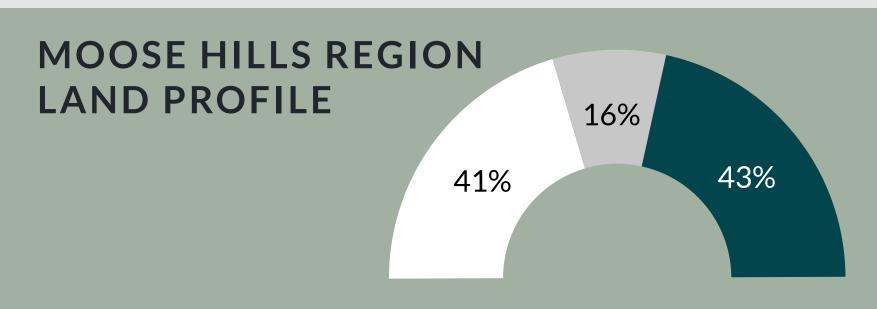


*Homeowners with a mortgage

Source: U.S. Census Bureau, 2013-2017 American Community Survey, Selected Housing Characteristics

LAND





Commercial Forest Land- private land managed for timber production, receiving a reduction in taxes and open to the public (foot access) for fishing and hunting

Publicly Owned Land-land owned by a public body

43%

Privately Owned Land- private land not enrolled in the Commercial Forest Program